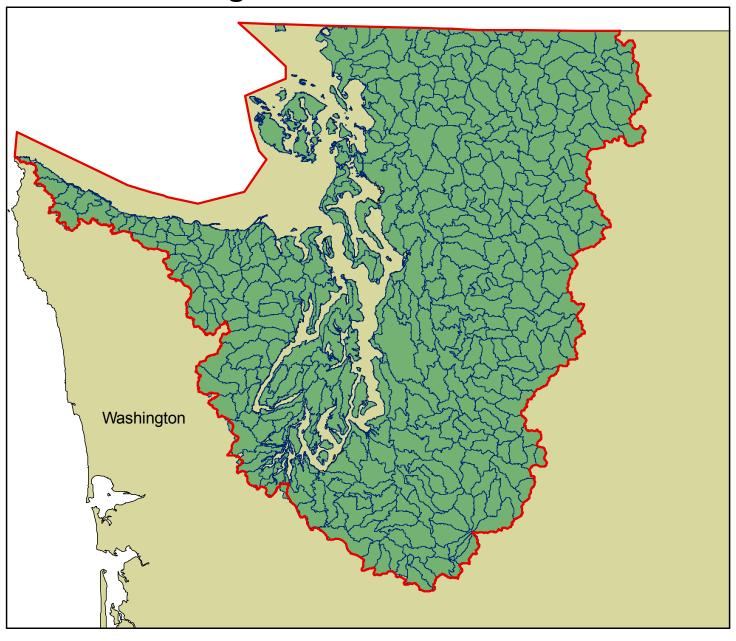
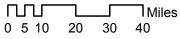
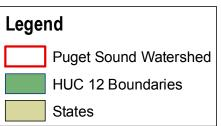
## **Puget Sound Watershed**









Projected Coordinate System: NAD 1983 UTM Zone 11N

Projection: Transverse Mercator

Data Sources:

HUC-12 Boundaries (NRCS-USDA and U.S. Federal & State Agencies),

Puget Sound Watershed (U.S. EPA),

and States (USGS)

Produced By: U.S. EPA Office of Water,

Office of Science and Technology, 18AUG2009

